





MAGNET SITE BOUNDARY MODIFICATION REQUEST



- Community Benefit
- Current Activity
- Magnet Site Boundary Modification Request





OVERVIEW

- Two Types of FTZ Sites
 - Magnet
 - User-Driven
- July 2009 City supports FTZ Application
 - 235 Acres at PV303 as FTZ Magnet Site
- February 6, 2017 Worksession



PV303 Foreign Trade Zone

COMMUNITY BENEFIT

- New Jobs
 - 529 Manufacturing Jobs
 - 370 Internet Fulfillment / Distribution Jobs
- Capital Investment
 - \$318M
- Increased Property and Sales Tax Revenues



PV303 Foreign Trade Zone

GPEC ECONOMIC IMPACT ANALYSIS – TOTAL DIRECT & INDIRECT REVENUES

Example #1(Jobs: 400; Payroll: \$18,000,000; Real Property Investment: \$76M;

Personal Property Investment: \$110M)

City of Goodyear 10-Year Revenue Impact Summary

CITY OF GOODYEAR	DIRECT REVENUES	INDIRECT REVENUES	TOTAL REVENUES
Total	\$7,418,766	\$3,620,070	\$11,038,837

City of Goodyear Total Revenue

	SALES TAX	PROPERTY TAX	UTILITY TAX	STATE SHARED REVENUES		TOTAL REVENUES
Total	\$4,525,236	\$1,787,218	\$341,283	\$928,989	\$3,456,111	\$11,038,837





GPEC ECONOMIC IMPACT ANALYSIS - PROPERTY TAX ANALYSIS



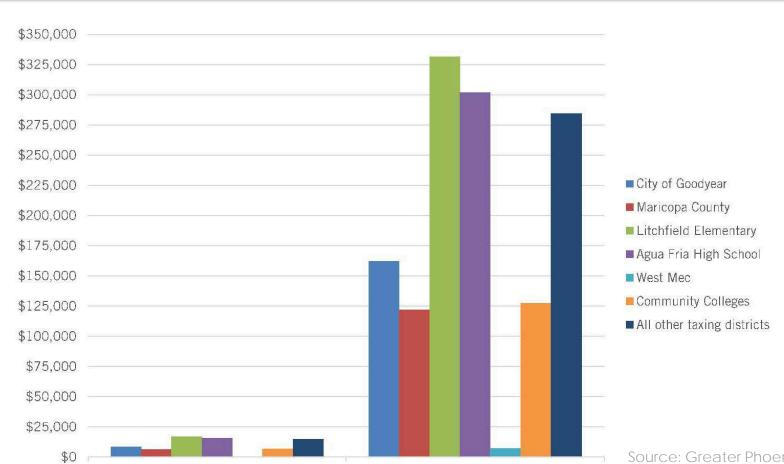
2016 Tax Levy \$68,756





GPEC ECONOMIC IMPACT ANALYSIS – PROPERTY TAX

FTZ PROJECT POTENTIAL LEVY



2016 ACTUAL TAX LEVY

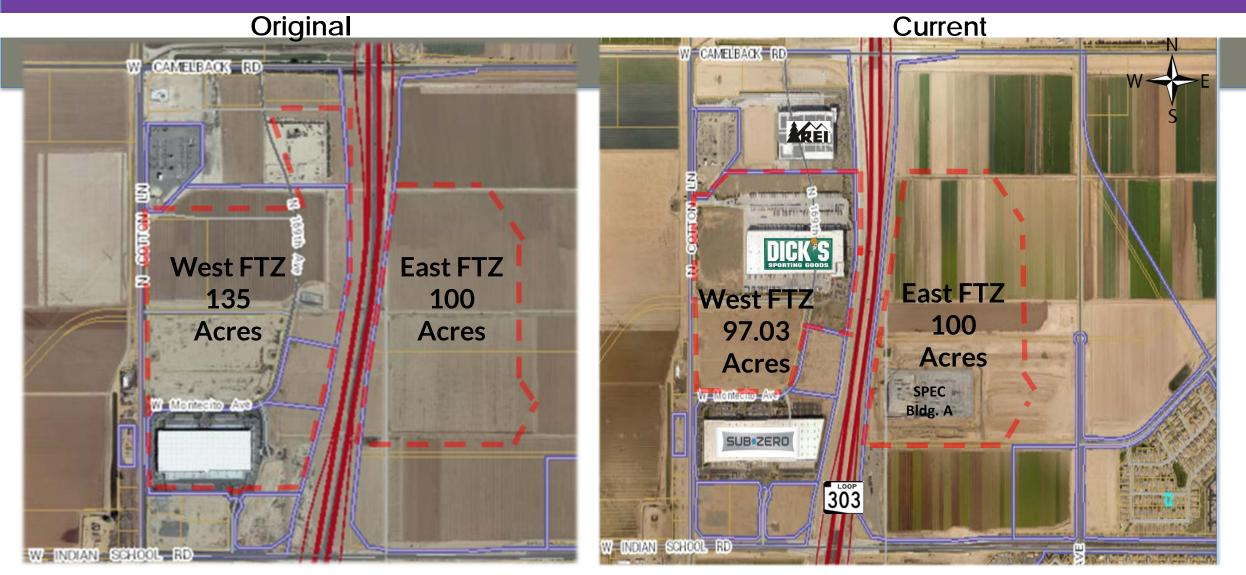
Example #2 (Real Property Investment: \$76M; Personal Property Investment: \$110M) -Existing Parcel #501-02-790

- FTZ designation generates more than 19 times the amount of property tax (over \$1.3M)
- Includes increase of \$153,600 to Goodyear & \$115,544 to Maricopa County
- School Districts increase of \$601,071 annually

Source: Greater Phoenix Economic Council Economic Impact Analysis using Minnesota IMPLAN Group for Maricopa County for PV303 FTZ Analysis – March 2017



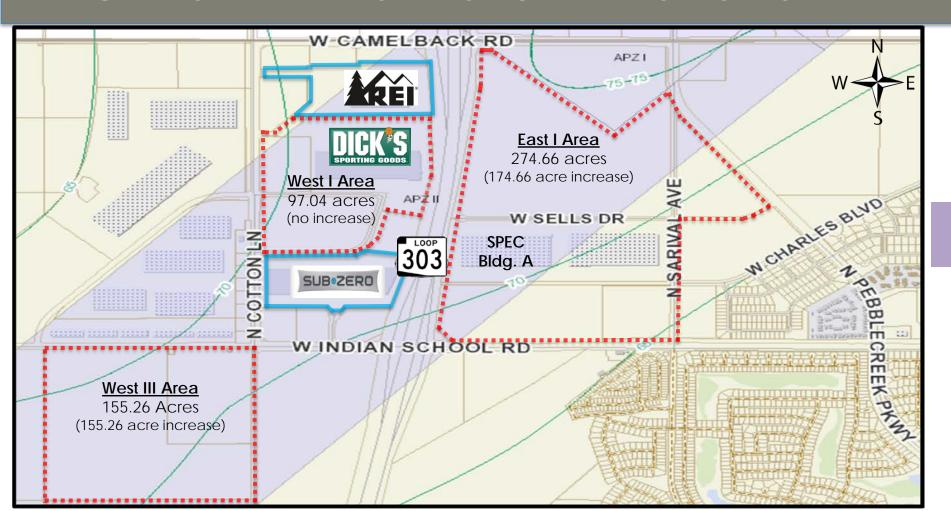








MAGNET SITE NET INCREASE OF 291.96 ACRES



New Magnet SiteUser Driven Sites



PV303 Foreign Trade Zone

RECOMMENDED ACTION

- Adopt Resolution changing the city approved Palm Valley/PV 303 FTZ Magnet Site boundary
- Action increases the total acreage from the original 235 acres to 526.96 acres
- Action also includes the city owned 40 acres at the southwest corner of Cotton Lane and Indian School Road

Questions and Discussion